

## **South Corridor South Dade TransitWay**



**TARC Presentation** June 16<sup>th</sup>, 2021





### **SMART Plan**









### **Basic Facts**

### **Length of Corridor**

20 miles of exclusive transit right-of-way, parallel to US-1

### **Limits**

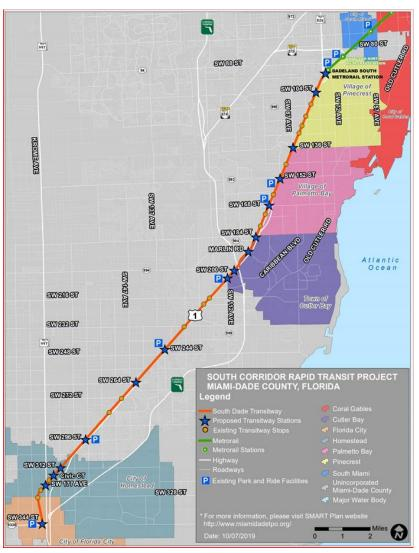
SW 344th Street Park and Ride/Bus Terminal to Dadeland South Metrorail Station

### **Approximately 46 intersections**

### **Municipalities**

Village of Pinecrest
Village of Palmetto Bay
Town of Cutler Bay
City of Homestead
City of Florida City

### **South Dade TransitWay**




**Corridor Data** 











Dadeland South Pinecrest, FL



SW 136<sup>th</sup> Street (Howard Dr./Falls) Pinecrest, FL



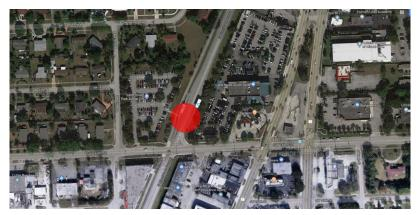
SW 104<sup>th</sup> Street Pinecrest, FL




SW 152<sup>nd</sup> Street Palmetto Bay, FL







SW 168<sup>th</sup> Street (Richmond Dr.) Palmetto Bay, FL



**Marlin Road Cutler Bay, FL** 



SW 184<sup>th</sup> Street (Eureka Dr.) **Cutler Bay, FL** 



SW 200<sup>th</sup> Street (Caribbean Blvd.) **Cutler Bay, FL** 







SW 112<sup>th</sup> Avenue (Allapattah Rd.) Cutler Bay, FL



SW 264<sup>th</sup> Street (Bauer Dr.) Unincorporated Miami-Dade County, FL



SW 244<sup>th</sup> Street / SW 248<sup>th</sup> Coconut Palm Drive Unincorporated Miami-Dade County, FL



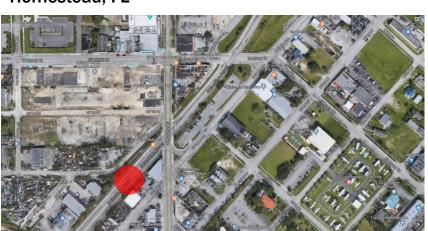
SW 296<sup>th</sup> Street Unincorporated Miami-Dade County, FL







SW 312<sup>th</sup> Street (Campbell Dr.) Homestead, FL



SW 177<sup>th</sup> Avenue (Krome Ave.) Homestead, FL



NE 2nd Drive (CIVIC) Homestead, FL

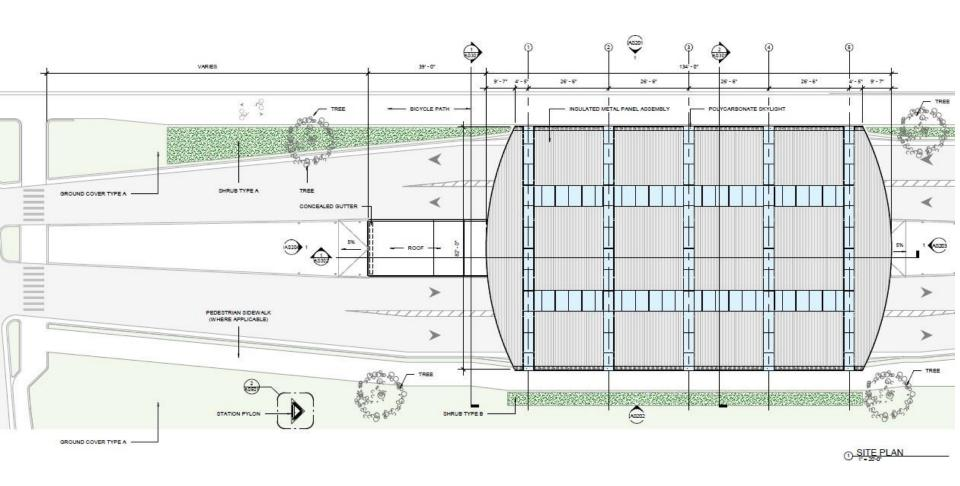


SW 344<sup>th</sup> Street (Palm Drive) Florida City, FL







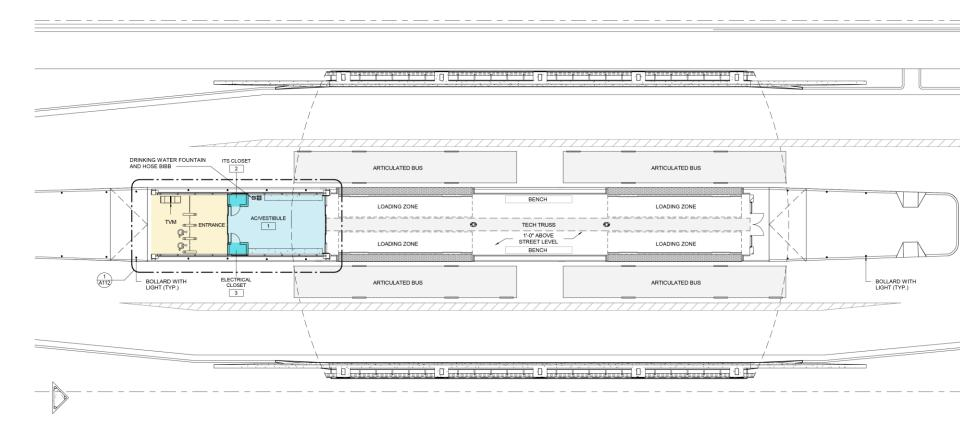


**Site Plan** 

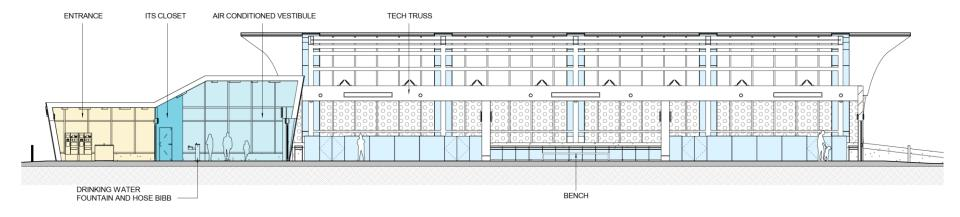






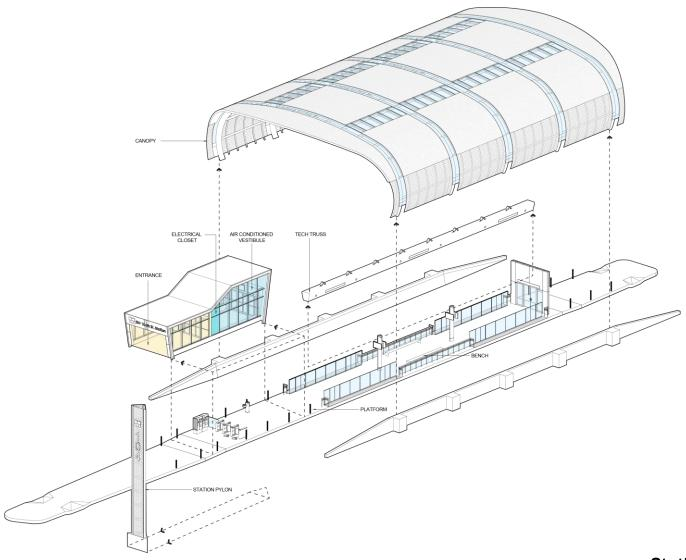


### Floor Plan



**Longitudinal Section** 

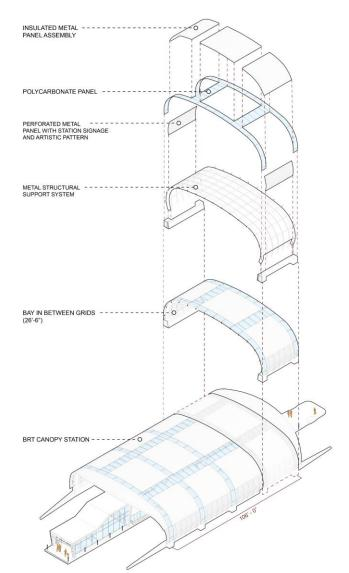




**Station Components** 









**Material Palette** 




16





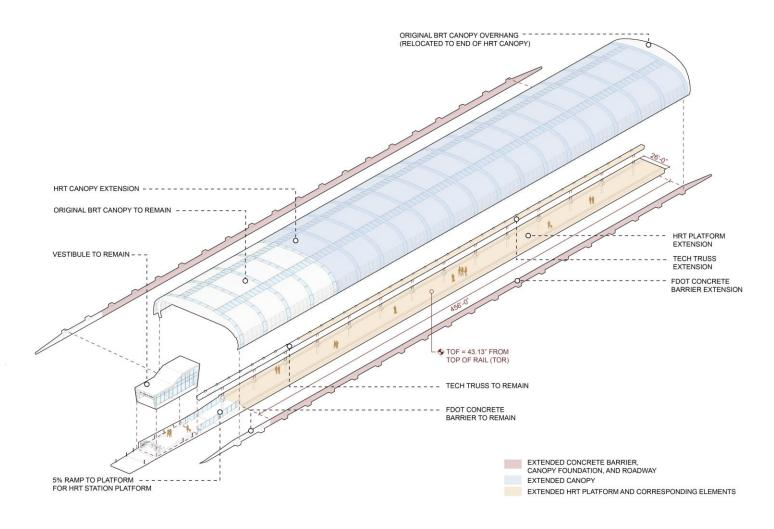
**Color Palette** 





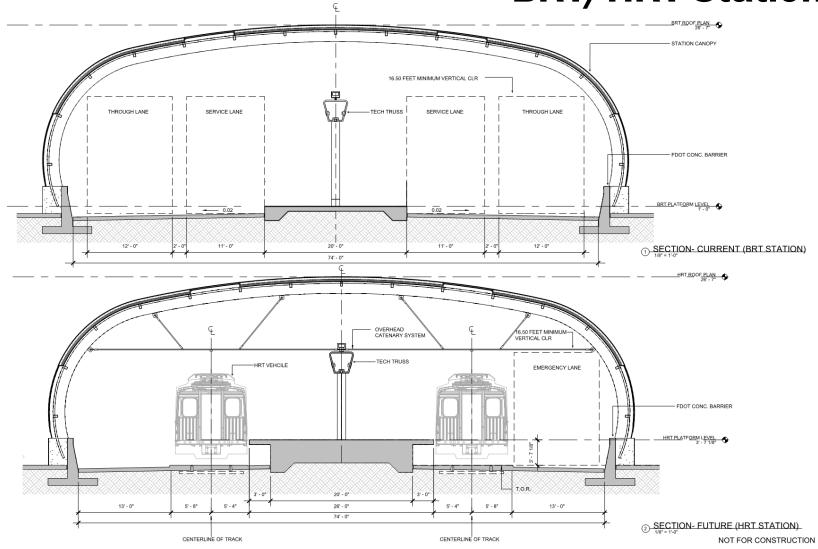


### **BRT/HRT Station**



**BRT to HRT Conversion** 

## **BRT/HRT Station**

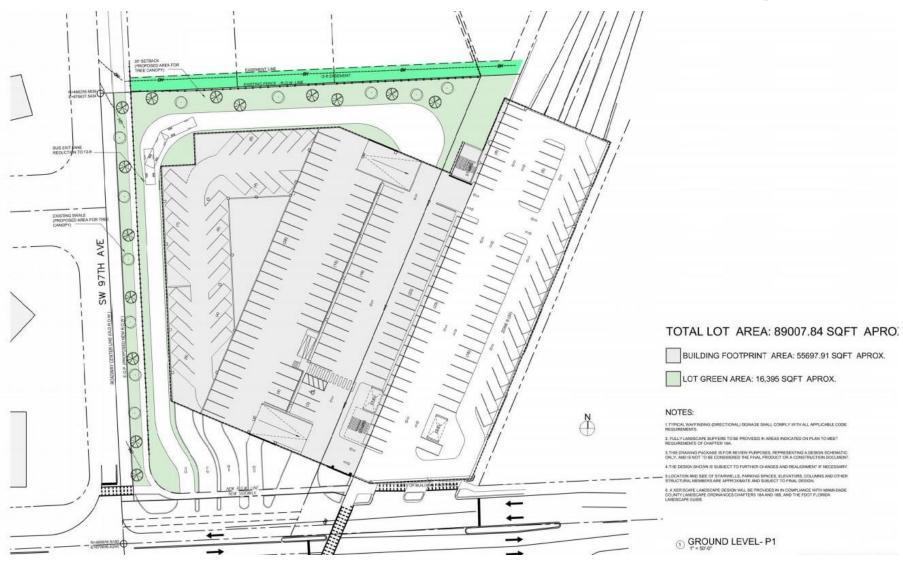


**BRT to HRT Conversion** 

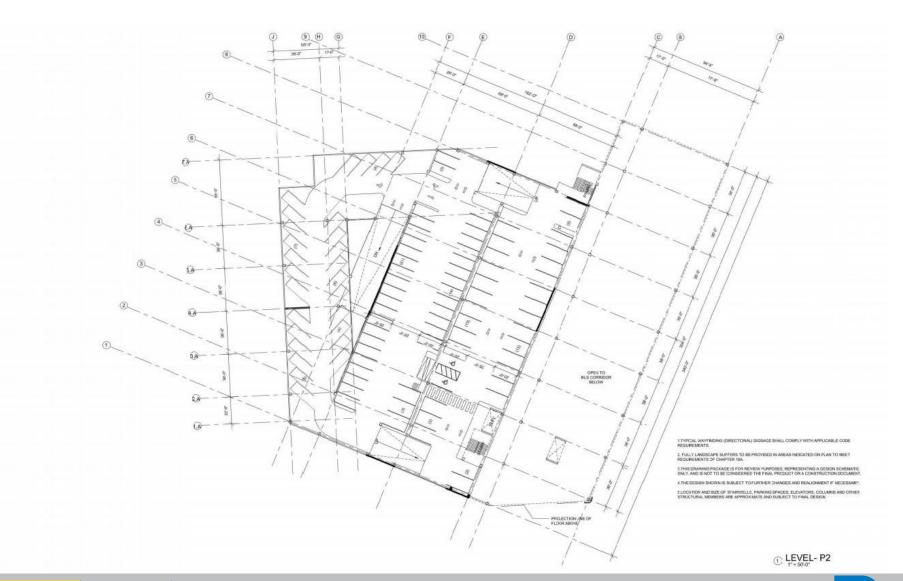












### 168th Street Park & Ride/Garage







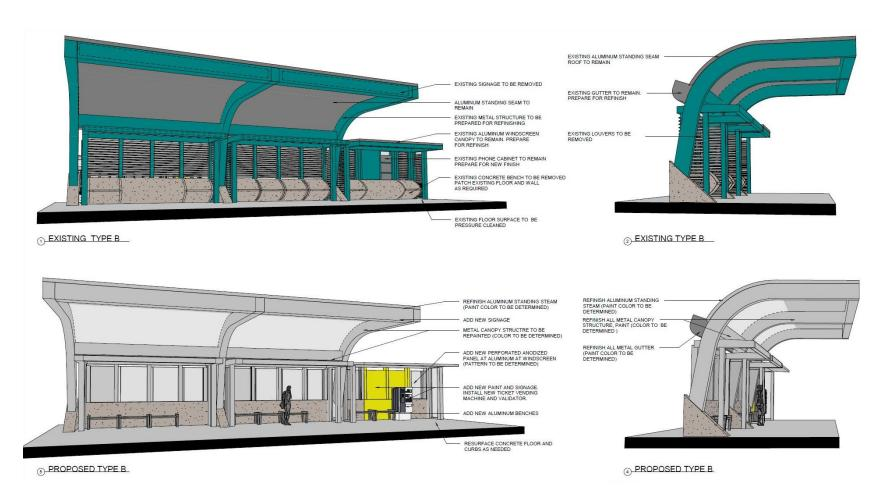













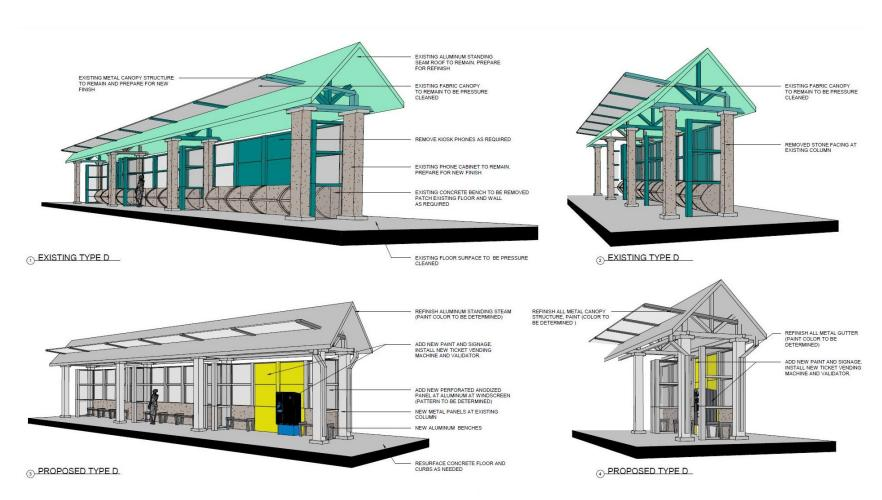












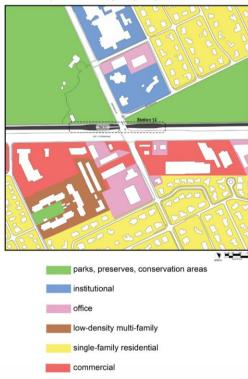




### **South Corridor: BRT Station** | Context Analysis Station 12 \_SW 152nd Street

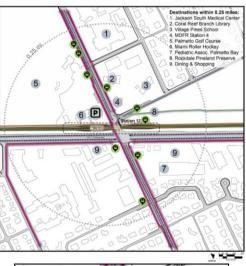
### Land Use

Station 12 is a hub located between outdoor recreation, medical facilities, civic institutions, retail, work, and residential areas.



### Circulation

Station 12 is accessible by pedestrians, by car, by bike, by bus, and by hike; it is walking distance to many local destinations.





## **Station** Landscape

#### **Urban Heat Island**

The surfaces surrounding Station 12 are predominately impervious and radiate heat.



building

**Context Analysis** 







### South Corridor: BRT Station | Vegetation Analysis Station 12\_SW 152nd Street

**Existing Vegetation & Shade**Station 12 is surrounded by multiple native plant communities, including the Rockdale Pine Preserve, and it currently has limited shade.



## **Station** Landscape

### Historic Vegetation Before development, this site was covered by Miami pine

rockland, now critically endangered, and marsh prairie.



Source: Vegetation Map of Southern Florida by John H. Davis, Jr.

**Vegetation Analysis** 





# Station Landscape

**South Corridor: BRT Station** | Local Texture, Material, and Views Station 12\_SW 152nd Street

Architectural



Proposed BRT Station Vestibule and Canopy



Proposed BRT Station Vestibule and Canopy



Existing South Dade Busway Signage



152nd St. Retail Plaza

Circulatory



US-1 & 152nd St. Intersection View Sout



US-1 & 152nd St. Intersection View Nor



Shared Use Path Connection to Miami Hock



Shared Use Path Along Rockdale Preserve



South Corridor Bus





Gumbo Limbo Roots



Rockdale Preserve Bat Habitat



Rockdale Preserve Pine Snag



ockdale Preserve Pineland Acacia Bloom



Strangler Fig on Sabal Palm

Local Texture, Material, & Views





# Station Landscape



**Illustrative Plan** 



# South Corridor South Dade TransitWay



**TARC Presentation**June 16th, 2021



